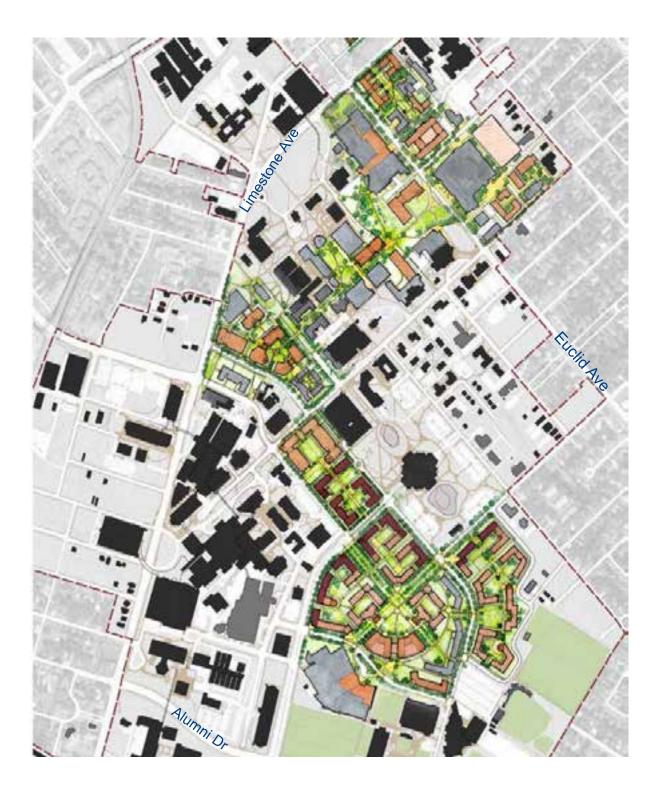
Housing Public/Private



HOUSING CONCEPT PLAN

Land Capacity Study By Ayers Saint Gross

OVERVIEW

- Preliminary framework to accommodate 7,000 9,000 beds in 4 districts each with supporting student life, open space, and parking
- Key Issues
 - Available Sites
 - Mix of units vs. capacity
 - Vision for Residential Life
 - Dining
 - Mobility: pedestrian, bicycle, transit, and parking

Available Sites



Housing: Phase 1 and 2a

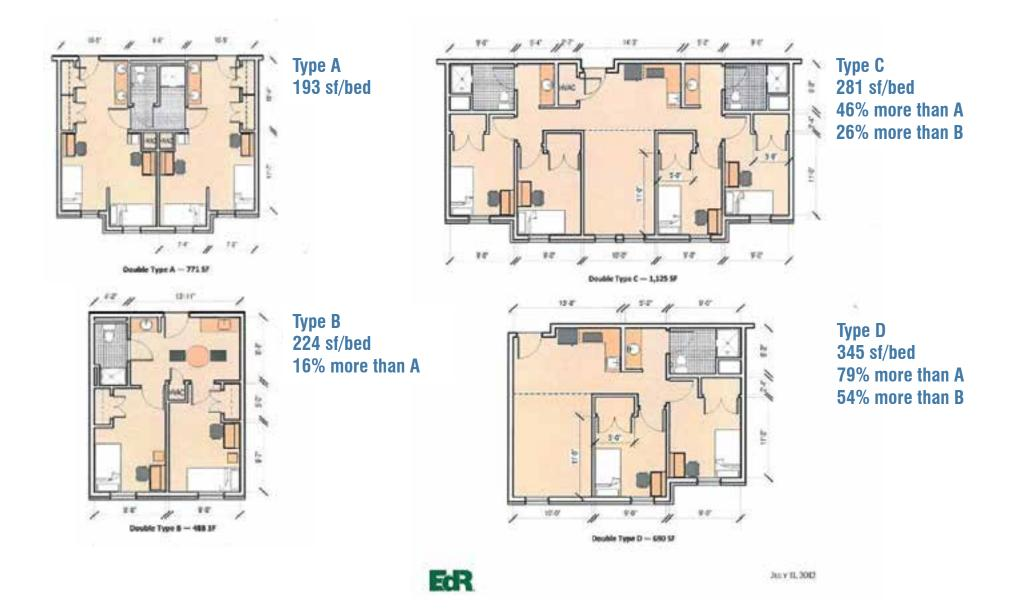


Blazer and Wildcat		1,131
Haggin 1 and 2		925
Cooperstown D and E	643	
		0 000 1

6,301 more beds needed to achieve 9,000

2,699 total

Room Configurations



OPEN SPACE NETWORK



Haggin Site



street view

Haggin Site



courtyard view

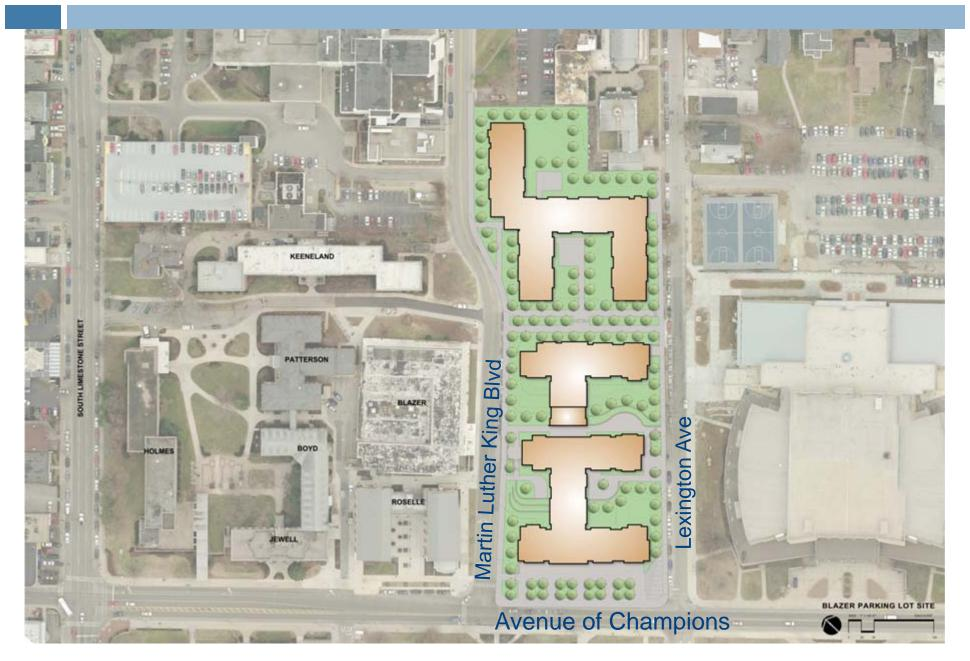
Haggin Site



Housing



Blazer and Wildcat Sites



Improve Streetscape and Pedestrian Safety




North District Summary

- Accommodate 2,000 + beds total
- Activate key corner Limestone and Avenue of Champions
- Improve streetscape and pedestrian safety on Avenue of Champions (longer term, City cooperation)
- Replace
 - Blazer Dining capacity (20,000 gsf)
 - Parking
- Significant utilities issues



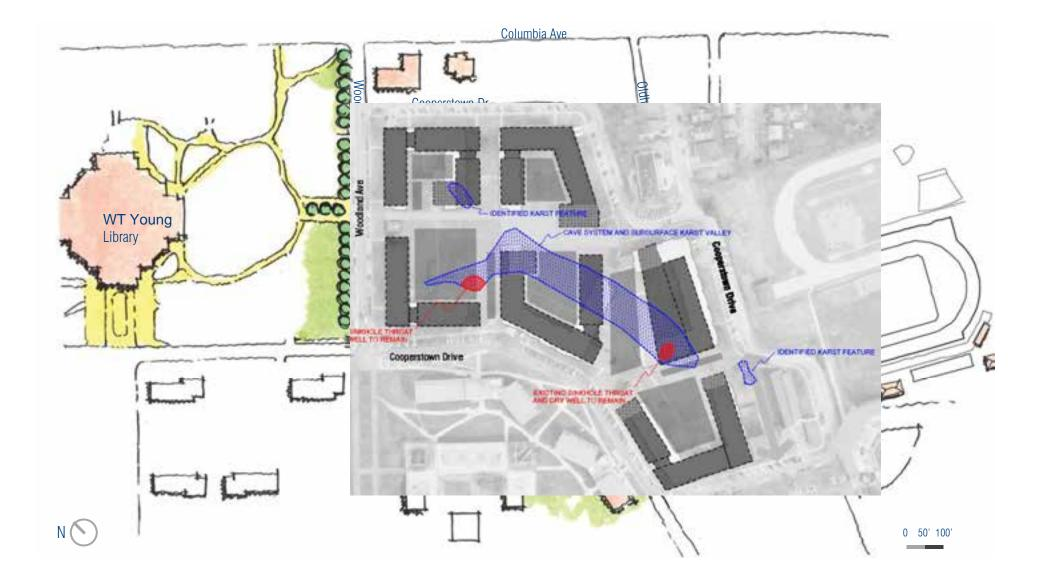
COOPERSTOWN



COOPERSTOWN - PROPOSED



Cooperstown - Geotech







Columbia Ave

Greek Park



Greek: ΣΑΕ



Greek: ΦM



Greek: AΦ



Greek: FH

HTTP://www.uky.edu/masterplan/

